

Australian Marine Parks

Quarterly Compliance Report

January, February and March 2021

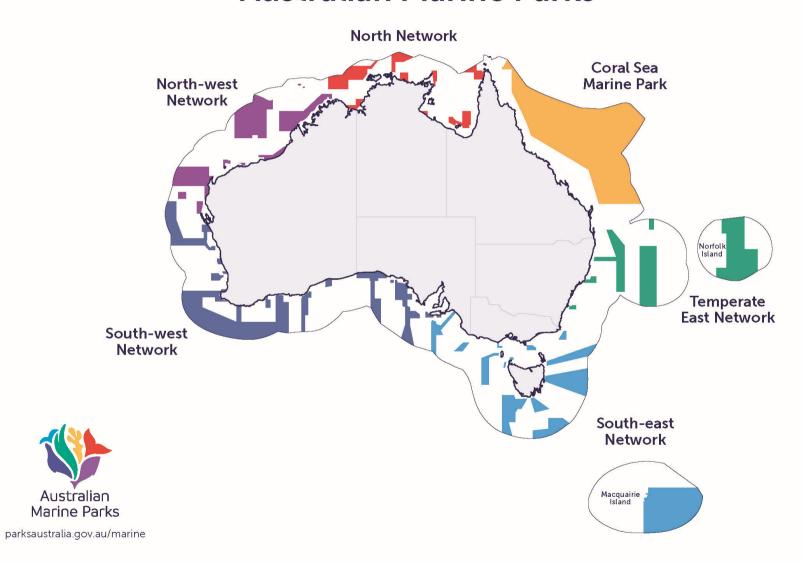




Abbreviations

Abbreviation	Explanation
ABF	Australian Border Force
AFMA	Australian Fisheries Management Authority
AFV	Australian Fishing Vessel
AMP	Australian Marine Park
AMSA	Australian Maritime Safety Authority
BBT	Papua New Guinea open narrow dingy style vessel
EPBC Act	Environment Protection and Biodiversity Conservation Act 1999
FAD	Fish Aggregating Device
FFV	Foreign Fishing Vessel
HPZ	Habitat Protection Zone
IVO	In vicinity of
MARPOL	Maritime Pollution
MBC	Maritime Border Command
MP	Marine Park
MUZ	Multiple Use Zone
NAVHAZ	Navigational Hazard
NFA	No Further Action
NPZ	National Park Zone
PA	Parks Australia
PIN	Penalty Infringement Notice
RFI	Request for Information
ROI	Record of Interview
RUZ	Recreational Use Zone
SPZ	Special Purpose Zone
SZ	Sanctuary Zone
Type 1	Indonesian traditional fishing vessel 1 sail
Type 2	Indonesian traditional fishing vessel 2 sails
Type 3	Indonesian motorised fishing vessel under 20m
Type 4	Indonesian motorised fishing vessel over 20m
VMS	Vessel Monitoring System

Australian Marine Parks



North	Coral Sea	Temperate East	South-east	South-west	North-west	
Arafura	Ashmore Reef	Central Eastern	Apollo	Abrolhos	Argo-Rowley Terrace	
Arnhem	Bougainville Reef	nville Cod Grounds Beagle		Bremer	Ashmore Reef	
Gulf of Carpentaria	Cato Reef	9		Eastern Recherche	Carnarvon Canyon	
Joseph Bonaparte Gulf	Coral Sea	Hunter	East Gippsland	Geographe	Cartier Island	
Limmen	Coringa Herald Cays	Jervis	Flinders	Great Australian Bight	Dampier	
Oceanic Shoals	Diane Bank	Lord Howe	Franklin	Jurien	Eighty Mile Beach	
Wessel	Flinders Reefs	Norfolk	Freycinet	Murat	Gascoyne	
West Cape York	Fraser Seamount	Solitary Islands	Huon	Perth Canyon	Kimberley	
	Frederick Reefs	Pimpernel Rock	Macquarie Island	Southern Kangaroo Island	Mermaid Reef	
	Holmes Reefs	Central Eastern	Murray	South-west Corner	Montebello	
	Kenn Reefs Lihou Reef		Nelson	Twilight	Ningaloo	
			South Tasman Rise	Two Rocks	Roebuck	
	Marion Reef		Tasman Fracture	Western Eyre	Shark Bay	
	Mellish Reef		Zeehan	Western Kangaroo Island		
	Moore Reefs					
	Osprey Reef					
	Saumarez Reefs					
	Shark Reef					
	Tregrosse Reefs					
	Vema Reef					
	Willis Islets					
	Wreck Reefs					

Compliance program

Introduction

Parks Australia's (PA) compliance program aims to achieve high levels of compliance by marine park users with the rules set out in the management plans. The program implements strategies and undertakes compliance actions that focus on achieving voluntary compliance through improving awareness and prevention, effective detection (surveillance and monitoring) and deterrence outcomes. The application of these strategies is informed using a risk-based approach, which enables the targeting of compliance priorities with informed decision-making and responses.

Risk assessments

Compliance risk assessments and evaluations are undertaken on an annual basis for each network of marine parks and the Coral Sea Marine Park to identify compliance risk sources and assess priorities. This information informs the preparation of annual network compliance plans, which in turn define the suite of actions that are to be undertaken by PA to address compliance risks.

Incident detection and activity monitoring

Compliance incidents in Australian Marine Parks (AMP) are detected through a number of sources including:

- **Aerial surveillance** Maritime Border Command (MBC), the Australian Maritime Safety Authority (AMSA), PA charter flights and state government partnership arrangements
- **Vessel patrols** Australian Border Force (ABF) / MBC and state government partnership arrangements
- Vessel Monitoring System Australian Fisheries Management Authority (AFMA) and state government partnership arrangements
- Acoustic monitoring Sound traps
- **Direct reporting** General public (1800 calls or emails) and reports from state or Commonwealth agencies.

Enforcement response

Deterrence of illegal activity through appropriate enforcement action is essential and is guided by the Enforcement Guidelines for Commonwealth Marine Protected Areas. Enforcement action is taken commensurate with the severity of the offence and may include:

- Administrative actions are used for minor offences and includes warning notices, advisory letters, infringement notices or cancellation of a permit or approval.
- Civil actions are used to reflect the need for economic deterrence to non-compliance and seeks to redress the harm done as a result of contraventions. Civil actions are initiated by the Minister and heard in the Federal Court.
- Criminal actions are used when offences involve significant environmental harm, serious
 intent or recklessness or repeat serious offenders. A person issued with a penalty
 infringement notice may elect to not pay an infringement notice and to have the matter heard
 in court.

Compliance information sensitivities

Due to the nature and sensitivity of the information used to create this document, some information including maritime patrols and aerial surveillance frequency and location have not been included or aggregated to protect the tactics, methodology and integrity of PA's compliance program and our various partner agencies.

Reporting illegal activity

If you witness or know about any illegal activity within an AMP, we urge you to report this activity.

All reports are completely voluntary and anonymous. If you chose to include your personal details, you may be contacted to provide more/greater details about your report.

You can report in one of two ways:

- 1. via our reporting hotline on **1800 852 975** where you can talk to one of our Marine Compliance Officers
- 2. via an email to marine.compliance@awe.gov.au



Report summary



Surveillance

23 surface patrols 478 aerial surveillance flights 832 VMS alerts

1 phone call to our 1800 reporting hotline



Incidents

49 compliance incidents 7 marine debris sightings¹ 1 ghost net²



Ongoing matters

1 ongoing case

4 investigations ongoing



Outcomes

6 legislative forfeitures conducted

1 vessel apprehension conducted

1 penalty infringement notice issued

9 warning notices issued

4 advisory letters issued

6 educate and disembark

26 no further action



Statistics

Last 12 months by quarter - incidents per network

Last 12 months by quarters - incidents per activity

Last 12 months by month - incidents per network

Last 12 months by month - incidents per activity

Last quarter - incidents per activity

Last quarter - incidents per network

Last quarter - Incident table

¹ Inc possible duplicate sightings

² Inc ghost nets not in marine parks

⁷ AMP - QUARTERLY COMPLIANCE REPORT

Incidents



Authorisation

- 1 x permit holder suspected of conducting unauthorised research activity in the Norfolk Island Marine Park. Date: 19 January
- 1 x public report received on potential non-compliance with permit conditions in the Norfolk Island Marine Park. Date: 25 January
- 1 x self-report received for potentially conducting unauthorised research through marine parks in the South-west Network. Date: 10 February
- 1 x self-report received on potential non-compliance with permit conditions by company undertaking historical sampling and analysis in the Dampier Marine Park. Date: 17 February
- 1 x self-report received on potential non-compliance with permit conditions by industry body using fish aggravating devices in the Ningaloo Marine Park. Date: 22 February
- 1 x charter fishing vessel sighted by aerial surveillance conducting activity in the South West Corner SPZ without a valid permit. Date: 14 March
- 1 x recreational fishing vessel potentially conducting unauthorised activity IVO the Lord Howe Island Marine Park. Date: 25 March

Commercial fishing

- 1 x commercial fishing vessel identified by VMS alert potentially operating in the Freycinet RUZ. Date: 11 February
- 1 x commercial fishing vessel identified by VMS alert potentially operating in the Tasman Fracture NPZ. Date: 17 February

Foreign Fishing

- 1 x Type II sighted by patrol vessel within the Ashmore Reef SZ. No assets were available to respond at the time but FFV later resighted and educated. Date: January
- 3 x Type II's sighted by aerial surveillance within the Ashmore Reef SZ. Vessels were inspected and educated. Date January
- 1 x Type III sighted by patrol vessel within the Ashmore Reef SZ. Vessel was inspected and subject to a legislative forfeiture. Date: January
- 1 x Type II sighted by patrol vessel within the Ashmore Reef SZ. Response was requested from but no assets available to respond. Date: February

- 9 x Type II's sighted by aerial surveillance within the Ashmore Reef SZ. Response was requested but no assets available to respond. Date: February
- 1 x Type II sighted by aerial surveillance in the Cartier Island SZ. Vessel was given a warning not to enter or transit through the sanctuary zone. Date: February
- 3 x Type II's sighted by aerial surveillance within the Ashmore Reef SZ. Response was requested from MBC and boats escorted from area. Date: March
- 4 x Type II's sighted by aerial surveillance within the Ashmore Reef SZ. Response was requested but no assets available to respond. Date: March
- 1 x Type II sighted by aerial surveillance within the Cartier Island SZ. Response was requested with MBC performing legislative forfeiture. Date: March
- 1 x Type II sighted by aerial surveillance within the Cartier Island SZ. Response was requested from MBC but no assets available to respond. Date: March
- 1 x Type III sighted by aerial surveillance within the Ashmore Reef SZ. Response was requested with MBC performing legislative forfeiture. Date: March
- 1 x Type III sighted by aerial surveillance within the Cartier Island SZ. Response was requested with MBC performing legislative forfeiture. Date: March
- 3 x FFV Type III's sighted by aerial surveillance within the Cartier Island SZ. 1 x apprehension (and vessel disposal at sea) and 2 x legislative forfeitures performed by MBC. Date March
- 1 x Type IV sighted by aerial surveillance within the Arafura MUZ. NFA as boat appears to be transiting and no sign of fishing. Date: March

Recreational Fishing

- 1 x recreational fishing vessel inspected by DBCA fishing inside the Geographe NPZ. Date: 9 January
- 3 x recreational fishing vessels sighted by NSW DPI surface patrol vessel fishing within the Pimpernel Rock NPZ. Date: 13 January
- 2 x recreational fishing vessel sighted by NSW DPI surface patrol vessel fishing within the Pimpernel Rock NPZ. Date: 24 January
- 1 x recreational fishing vessel sighted by NSW DPI surface patrol vessel fishing within the Pimpernel Rock NPZ. Date: 2 February
- 1 x recreational fishing vessel sighted by NSW DPI surface patrol vessel fishing within the Pimpernel Rock NPZ. Date: 8 March
- 1 x public report received for recreational fishing vessel potentially fishing within the Tasman Fracture NPZ. 22 March

Ghost nets

1 x ghost net sighted by aerial surveillance inside the Oceanic Shoals MUZ. Response was requested but net too big for retrieval at the time with contractors organised for collection. Date: 18 January

Marine debris

- 1 x FAD sighted by aerial surveillance within the Tregrosse Reefs HPZ. Retrieval requested but no asset available to respond. Date: 3 February
- 1 x FAD sighted by aerial surveillance within the Oceanic Shoals SPZ. Retrieval requested but no asset available to respond. Date: 1 March
- 2 x FADs sighted by aerial surveillance within the Arafura SPZ. Retrieval requested but no asset available to respond. Date: 12 March
- 1 x FAD sighted by aerial surveillance within the Oceanic Shoals SPZ. Retrieval requested but no asset available to respond. Date: 17 March
- 2 x FADs sighted by aerial surveillance within the Kimberley MUZ. Retrieval requested but no asset available to respond. Date: 26 March

<u>-</u>

Ongoing matters

Cases

1 x AFV identified by VMS alert is being investigated for conducting commercial fishing activity within the Oceanic Shoals MUZ. Dates: 4 to 10 September 2018



Outcomes



Apprehension

1 x vessel apprehension performed by MBC on Type III FFV sighted by aerial surveillance in the Cartier Island SZ

Legislative Forfeiture

1 x legislative forfeiture performed by MBC on FFV Type II sighted by aerial surveillance in the Cartier Island SZ

5 x legislative forfeitures performed by MBC on multiple FFV Type III's sighted by aerial surveillance and surface patrol in the Ashmore Reef SZ and Cartier Island SZ

Penalty Infringement Notices

1 x recreational fishing vessel inspected by NSW DPI fishing inside the Pimpernel Rock NPZ

Warning Notice

- 1 x AFV identified by VMS alert conducting commercial fishing activity within the Argo-Rowley Terrace MUZ and Mermaid Reef NPZ³
- 1 x AFV identified by VMS alert is being investigated for conducting commercial fishing activity within the Huon MUZ⁴
- 1 x AFV identified by VMS alert is being investigated for conducting commercial fishing activity within the Huon MUZ⁵
- 1 x recreational fishing vessel inspected by DBCA fishing inside the Geographe NPZ
- 1 x recreational fishing vessel inspected by NSW DPI fishing inside the Cod Grounds NPZ
- 3 x recreational fishing vessels inspected by NSW DPI fishing inside the Pimpernel Rock NPZ
- 1 x recreational fishing vessel sighted by aerial surveillance fishing inside the Pimpernel Rock NPZ

Advisory Notice

1 x recreational fishing vessel inspected by NSW DPI fishing inside the Pimpernel Rock NPZ

³ Incident occurred in June 2019, investigation finalised and warning issued in March 2021

⁴ Incident occurred in December 2020

⁴ Incident occurred in March 2019, investigation finalised and warning issued in March 2021

⁵ Incident occurred in November 2020, investigation finalised and warning issued in March 2021

- 1 x research vessel collecting samples within multiple marine parks in the South-west Network
- 1 x charter fishing vessel sighted by aerial surveillance operating inside the Coral Sea HPZ⁴
- 1 x commercial fishing vessel identified by VMS alert conducting activity inside the West Cape York NPZ & HPZ⁵

Education

6 x Type II's investigated inside Ashmore Reef SZ and educated to leave the area

NFA

- 1 x commercial fishing vessel identified by VMS alert operating in the Wessel HPZ⁶
- 1 x recreational fishing vessel inspected by NSW DPI fishing IVO Pimpernel Rock NPZ
- 2 x public report received on potential non-compliance with permit conditions by a researcher and a film maker conducting activities in the Norfolk Island Marine Park
- 1 x recreational fishing vessel inspected by NSW DPI fishing IVO Lord Howe Island Marine Park
- 1 x commercial fishing vessel sighted by aerial surveillance operating in the Freycinet RUZ
- 1 x commercial fishing vessel identified by VMS alert operating in Tasman Fracture NPZ
- 1 x public report received on potential non-compliance with permit conditions by an industry body using fish aggravating devices in the Ningaloo Marine Park
- 16 x FFV's sighted by aerial surveillance and surface patrol in the Ashmore Reef SZ & Cartier Island SZ
- 1 x commercial fishing vessel investigated for a VMS alert in the West Cape York NPZ
- 1 x FFV Type IV sighted by aerial surveillance transiting through the Arafura MUZ

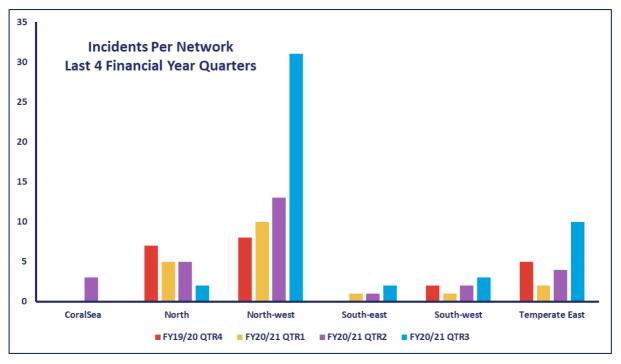
Ongoing investigation

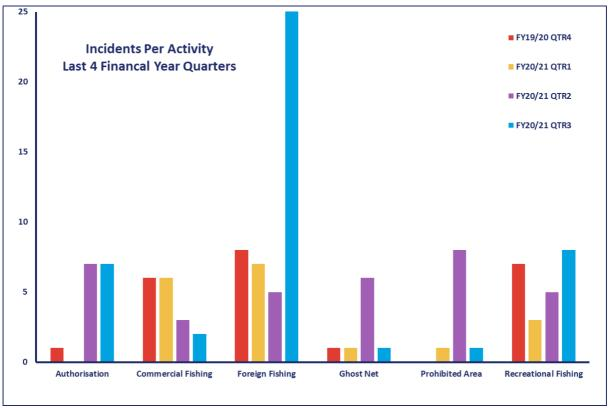
- 1 x self-report received on potential non-compliance with permit conditions by company undertaking historical sediment sampling and analysis in the Dampier Marine Park.
- 1 x AFV recreational fishing vessel sighted by NSW DPI surface patrol fishing in the Pimpernel Rock NPZ.
- 1 x charter fishing vessel sighted by aerial surveillance conducting activity in the South West Corner SPZ without a valid permit.
- 1 x public report received for recreational fishing vessel potentially fishing within the Tasman Fracture NPZ.

⁵ Incident occurred in November 2020

Statistics

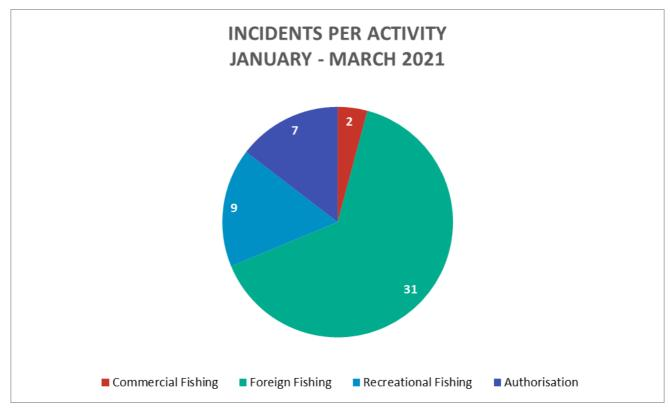


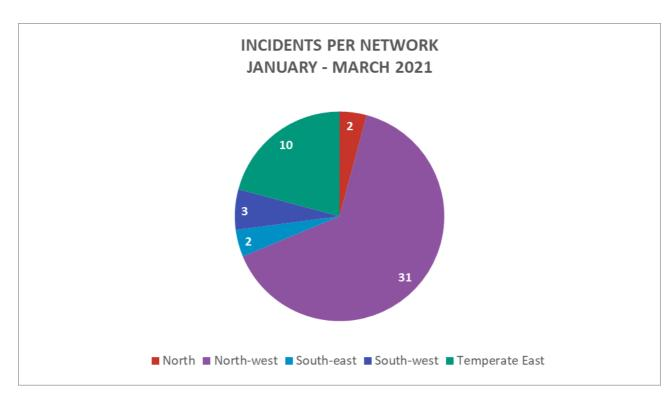




Network summary

January to March 2021





	North	Coral Sea	Temperate East	South- east	South- west	North- west	Totals
Compliance Incidents	2		10	3	3	31	49
Ghost Nets (in AMP)	1						1
Marine Debris (in AMP)	4	1				2	7
RFIs	1						1
Cases (commenced in quarter)							-
Educational Boarding's						6	6
Warning Notices			5	2	1	1	9
Advisory Letters	1	1	1	1			4
NFA (not inc. notable incidents)	3		4	2		17	26
PINs			1				1
Civil Litigation (commenced in quarter)							-



Appendix: footnotes

1 VMS alerts

The Parks alert service is a free tool established in partnership with AFMA aimed at avoiding non-compliance in AMPs. When a vessel enters an AMP where the nominated primary gear type is not allowed, an alert message is sent to PA and to the fishing vessels nominated contact via email and/or as an SMS message to a nominated phone. PA conducts assessments of all VMS alerts and takes appropriate action if illegal activity is suspected. Fishing vessels must transit at more than 5 knots through an AMP NPZ.

2 RFI notices

When PA suspects that a breach of the EPBC Act may have occurred, a request for information (RFI) may be sent to the alleged offender allowing them the opportunity to explain their actions, in accordance with natural justice principles.

An investigation into suspected offences may highlight the need for additional information and RFI's may be used to obtain information for this purpose.

3 FFVs in prohibited areas and educational boarding's

The traditional fishing practices of Indonesian fishers are recognised in a memorandum of understanding (MOU) between Australia and Indonesia. The MOU allows fishing of a specified area, adjacent to the Ashmore Reef and Cartier Island Marine Parks (Sanctuary Zones), by Indonesian fishers using traditional means (sail powered) for specific species. Vessels are not permitted to enter Sanctuary Zones; however, variable weather conditions and force majeure situations may impact on sail powered vessels leading to illegal transit through prohibited areas.

MBC conducts investigative boardings of FFVs in the MOU box to ensure compliance with Australian laws. FFVs found to be compliant with Australian laws will generally be provided with educational materials. Non-compliant FFVs may be issued warnings for minor breaches whereas more serious matters may lead to criminal prosecutions and forfeiture/destruction of the fishing vessel involved in the offence.

AFMA leads investigations and prosecutions into illegal fishing matters in AMPs with support from PA for EPBC Act offences.



parksaustralia.gov.au/marine



